

Purpose & Agenda

<u>Purpose</u>: Provide information to the Highlands Council and public, to determine the local support for proceeding with detailed design and construction.

Agenda:

- NJDEP The State of New Jersey's Shore Protection Program
- Overview of USACE Process
- Study Findings & Recommended Plan
- Washington Approval of Final Report
- Detailed Design and Construction

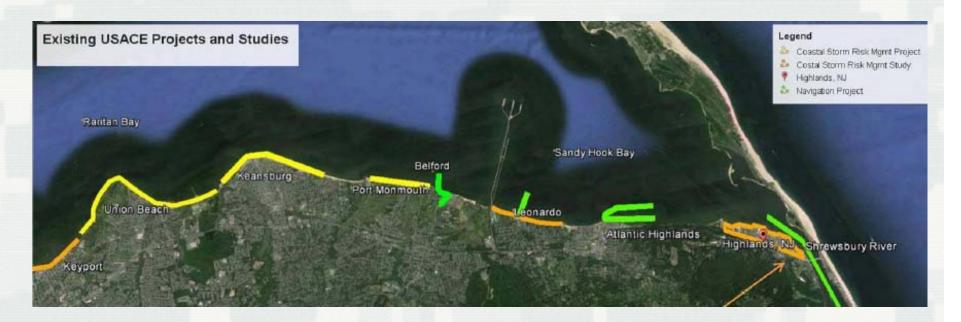




Study Authority

 Study Resolution adopted by House Committee on Public Works and Transportation, on 1 August, 1990, to

"...provide erosion control and storm damage prevention for the Raritan Bay and Sandy Hook Bay."



Civil Works Process

- Study Authority & Appropriations
- Reconnaissance Phase
 - ▶ Determine Federal Interest
 - ▶ Identify Local Partner to Cost Share 50/50
- Feasibility Phase
 - ▶ Determines the Recommended Plan
 - ► Congressional Project Authority to Proceed to →
- Pre-Construction Engineering & Design (PED)
 - Detailed Design the Authorized Plan
- Construction
- Operation & Maintenance



Reconnaissance Phase

- Raritan Bay and Sandy Hook Bay Reconnaissance Report - 1993
 - ► Focus on Port Monmouth, NJ
- Pre-Feasibility for Highlands 2000
- Feasibility Cost Sharing Agreement with NJDEP 2001
- Study stalled in 2003 due to lack of support.





"Sandy Bill", Public Law 113-2

- Sandy Disaster Relief Appropriations
 - ► \$5.34B to USACE from Maine to Virginia for "necessary expenses related to the consequences of Hurricane Sandy..." including:
 - Complete Existing Studies
 - Construct Authorized Projects
 - Operations & Maintenance of Completed Projects
 - Emergency Rehabilitation of Damaged Projects



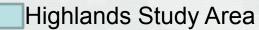
Implications of PL 113-2 for Highlands

- Highlands included as an ongoing "Sandy" feasibility study.
 - ▶ Remaining \$1.5M in Federal funds to complete study at full Federal expense, accounting for post-Sandy conditions.
 - ▶ PL 113-2 provides funding for the detailed design phase.



Study Area





Federal Navigation Channel



Study Area



Status of Feasibility Work

- Existing Conditions and Problem ID
- Future Without Project/No Action
- Alternatives Developed
- Analysis of Alternatives
- Draft Report / Public Input
- Completion of Feasibility Report





Hurricane Sandy Damages



Future Without Project Conditions

- Future conditions predicted, based on past events.
- Hurricane Sandy was estimated to be a 190 yr storm at Highlands
 - •1,200 out of 1,500 structures damaged by Hurricane Sandy
 - •Sea level rise: 0.7 ft increase expected over next 50 years
- Long history of flood damages will continue.



Alternative Plans

- ➤ Alternative 1 Update of Pre-Feasibility Plan
- Alternative 2 Non-Structural Plan
- ➤ Alternative 3 Offshore Closure Plan
- ➤ Alternative 4 Beach and Dune Plan
- ➤ Alternative 5 Hybrid Plan
 - Several variations of Alternative 5 Alternative 5e Selected
- ➤ Alternative 5e Recommended Plan
 - Approximately 8000-ft. Shoreline, Includes:
 - o Sheetpile I-Wall Floodwalls
 - Concrete T-Wall Floodwalls
 - Road Closure Structure
 - Raised Ground elevation
 - Optimized to elevation 14' NAVD88
 - Estimated Cost: \$120M.
 - Benefit to Cost Ratio (BCR): 2.7



Response to Previous Public Meetings


TWO MAJOR TAKEAWAYS:

- > Maintain Waterfront Access!
- > What will the project look like?

Public Comment Period – Summer 2015


- > 35 Unique Comments from Residents
 - Support and opposition for the project.
 - Concerns about losing waterfront characteristic of Town.
 - Concerns about implementation before next big storm.
 - Questions about the cost-share.













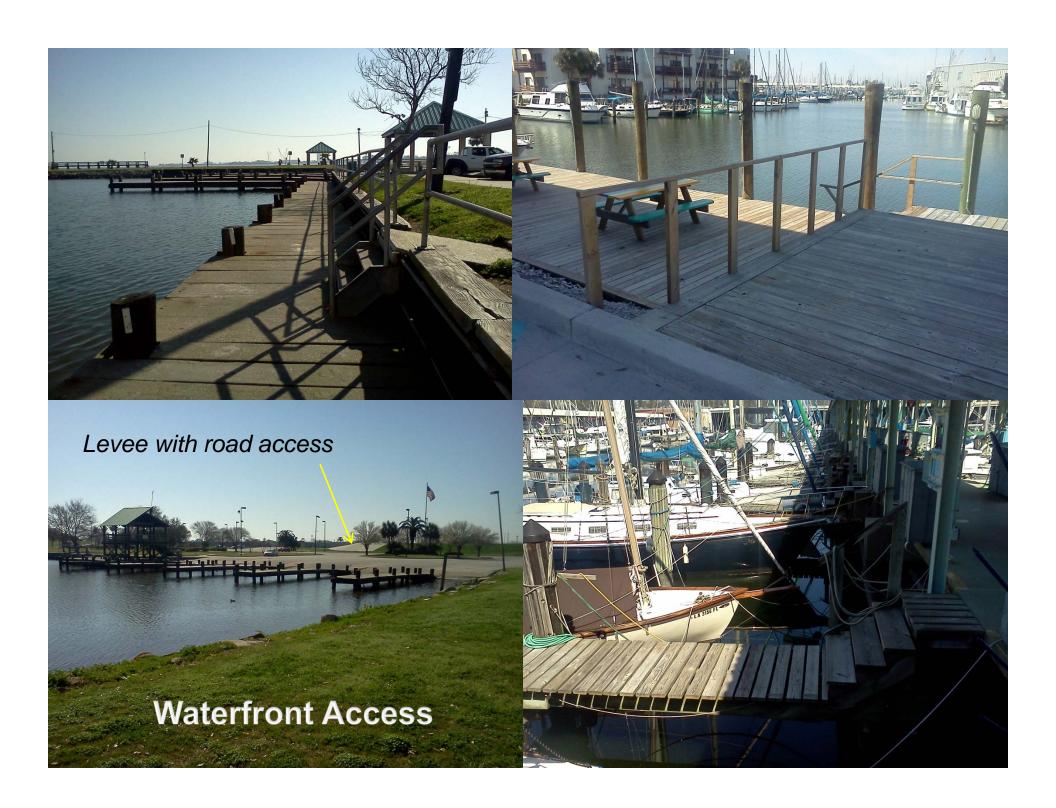




deservation of the same



 $\textbf{BUILDING STRONG}_{\text{\tiny{\$}}}$



> What will the project look like?



Raised Roadways



Floodwall & Raised Ground Surface (grass berm with interior floodwall)










Road Closure Gate




Floodwalls





















Interior Drainage Structures













Recommended Plan



Design - 1% chance probability of exceedance (100yr event)

Economics

Project First Cost: \$119,473,000 \$253,000

Annual O&M:

BCR 2.7

Features

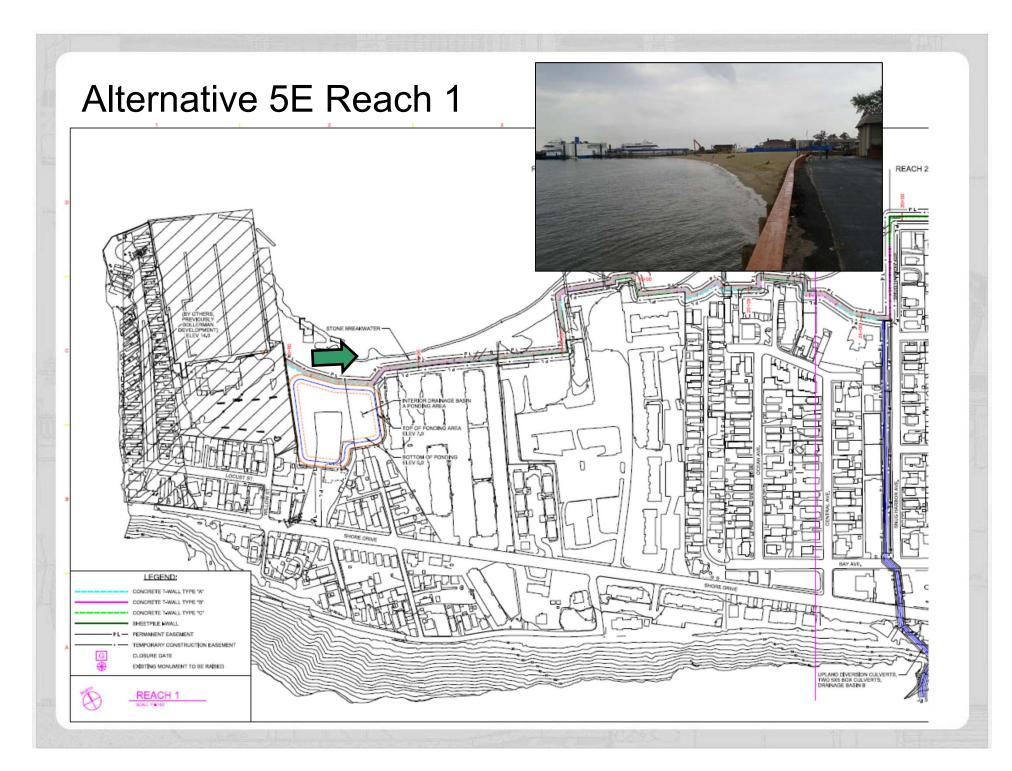
- 10,700 ft. of floodwall (T type and I Type)
- Elevation +14 feet NAVD88
- Pump Station (300 cfs)
- Detention Pond (1.6 acres)
- Pressurized Pipes (1600 lf)
- 1 x 55 ft closure gate





Interior Drainage Analysis





LEGEND:

CONCRETE T-WALL TYPE "A"

CONCRETE T-WALL TYPE "B"

CONCRETE T-WALL TYPE "C"

SHEETPILE | WALL

- PERMANENT EASEMENT

TEMPORARY CONSTRUCTION EASEMENT

G

CLOSURE GATE

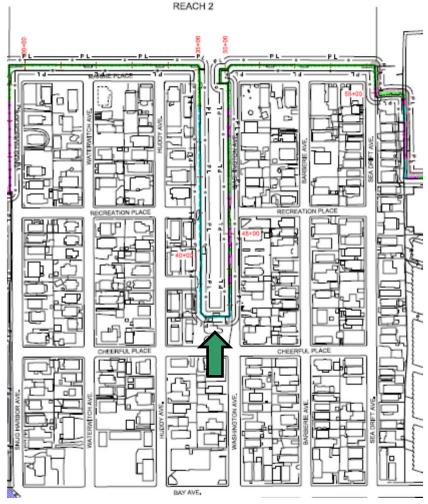
EXISTING MONUMENT TO BE RAISED



REACH 2



Alternative 5E Reach 2



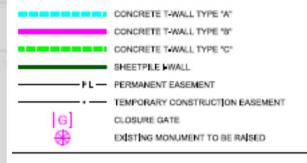






Alternative 5E Reach 4

LEGEND:





REACH 4







Next Steps

- Complete Final Report April 2017
 - ► Letter of Support Required Commitment to Project
 - Completion Environmental Coordination
 - ▶ Agency Technical Review
- Washington Level Approval July 2017
- Begin Detailed Design August 2017
 - ▶ Design Agreement Financial Commitment to Design
- Project Partnership Agreement January 2018
 - ► Financial Commitment to Construction





COMMENTS / QUESTIONS

USACE

David Gentile, Project Manager 26 Federal Plaza New York, NY 10278 917-790-8483 david.t.gentile@usace.army.mil

Jason Shea, Section Chief, Planning Division 917-790-8727 jason.a.shea@usace.army.mil

Olivia Cackler, Senior Planner 917-790-8705 olivia.n.Cackler@usace.army.mil

Draft Report (Final to be posted upon approval):

http://www.nan.usace.army.mil

NJDEP

Debbie Voelbel, Environmental Specialist 3 NJDEP Bureau of Coastal Engineering 732-255-0767

deborah.voelbel@dep.nj.gov

